

Public planning and recreational cycling

Endnu mere medvind til cykelglæden – Konference 5. januar 2023 - Nybork

> Dr. Bernhard Ensink Strategic Advisor

Recreational & touristic cycling ... People love it ...



Promotion of cycling in Denmark on a Dutch website ...

https://www.snp.nl/reis/denemarken/jutland?utm_source=NatureScanner.nl&utm_medium=affiliate&utm_campai gn=TradeTrackerNL

Recreational cycling delivers on ...

- People ... people love it!
- Planet ... it brings people closer to nature enables them to travel around actively and sustainably
- Profit ... it gives great return on investment

Recreational cycling ...

- ... must be on the policy agendas where big things are discussed
- ... needs lines on maps
- ... and data in basic documents

Civil servants make the difference ...

- they get big things on agendas and into policy documents
- they get lines on maps
- they get important data into basic documents



Content

Focus on what civil servants can do.

1. Lines on maps

2. Recreational cycling as big thing on the agendas and in policy documents

3. Lines and Data in basic documents and on maps

(c) Bernhard Ensink

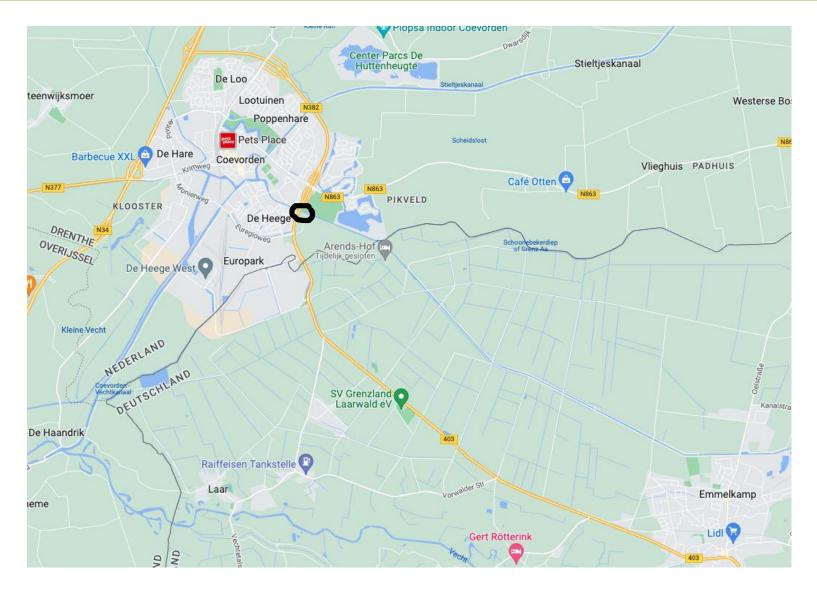
Main focus on the rural areas, villages and towns



1. Lines on maps

Lines on maps can avoid future infrastructural barriers for cycling

Example 1: Cross-border route at Coevorden (NL) (1)



Example 1: Cross-border route at Coevorden (NL) (2)



https://www.google.nl/maps/@52.654519,6.7548224,3a,60y,90t/data=!3m6!1e1!3m4!1seSw_f0LbbCeQyuGsK1fD9Q!2 e0!7i16384!8i8192

Example 1: Cross-border route at Coevorden (NL) (3)



https://www.google.nl/maps/@52.654519,6.7548224,3a,60y,90t/data=!3m6!1e1!3m4!1seSw_f0LbbCeQyuGsK1fD9Q!2 e0!7i16384!8i8192

Example 2: South of Hoogeveen (NL) (1)



https://www.google.com/maps/@52.6441704,6.4358709,3a,60y,180h,90t/data=!3m6!1e1!3m4!1sZ 11sX0bkrT3gIRUm4ViWng!2e0!7i16384!8i8192?hl=nl

Example 2: South of Hoogeveen (NL) (2)




Example 2: South of Hoogeveen (NL) (3)



Er komt een fietsbrug naast het huidige viaduct over de N48 bij Linde. Foto: Artizzl Media / Peter Nefkens

Example 2: South of Hoogeveen (NL) (4)

'Fietspad over ecoduct Stiggeltie is ongewenst'



unwanted' Important issue: Cycling and nature. Here: Plan to put a cycle path on the ecoduct was cancelled.

'Cycle path via ecoduct

Zuidwolde – De aanleg van een fietspad over het ecoduct Stiggeltie is in de ogen van Natuurvereniging Zuidwolde geen goede zaak. Cijfers uit het jongste rapport over het gebruik van de ecoducten Suthwalda en Stiggeltie tonen aan dat door de dieren met name meer gebruik wordt gemaakt van Stiggeltie.

https://de-wolden.nieuws.nl/nieuws/24340/fietspad-overecoduct-stiggeltie-is-ongewenst/

Example 2: South of Hoogeveen (NL) (5)



Example 3: Province of Utrecht (NL) (1)

Overeenstemming over fietsbrug ter vervanging pont Nieuwer Ter Aa

Nieuwsbericht | 15-12-2022 | 14:30

Gezamenlijk persbericht ministerie van Infrastructuur en Waterstaat, provincie Utrecht en gemeente Stichtse Vecht



https://www.rd.nl/artikel/1002341-fietsbrug-vervangt-pont-nieuwer-ter-aa

Deal about bicycle bridge that will replace the ferry

Partners:

Ministry of Infrastructure, province of Utrecht and municipality Stichtse Vecht

Dutch organisations join lobby efforts ...

GOEDE EN AANTREKKELIJKE STAD-LANDVERBINDINGEN ZIJN CRUCIAAL

Recreatieve bestemming onvoldoende bereikbaar per fiets



Om fietsers te kunnen laten genieten van het moois dat hun regio te bieden heeft, is volgens Fietsplatform, ANWB, Fietsersbond en wielersportbond NTFU een evenwichtig netwerk van geschikte en goed onderhouden paden en wegen nodig. Fietsinfrastructuur die aansluit op de behoeftes van de fietser. Reachability by bicycle of recreational destinations not good enough

Lobby-Partners:

St. Fietsplatform ANWB Fietsersbond (daily cyclists) NTFU (sports cyclists)

15 december 2022






Structuurvisie Infrastructuur en Ruimte

Nederland concurrerend, bereikbaar, leefbaar en veilig





Structural vision on Infrastructure and Space (Min. Infra & Environment.)

NL 2012:

DK 2012:

Spatial Planning (Min. of Environment) 2. Recreational cycling as a big thing on the agendas and in policy documents

Spatial en Infrastructur planning: Dutch Example (2012)



Structuurvisie Infrastructuur en Ruimte

Nederland concurrerend, bereikbaar, leefbaar en veilig




A vital and beautiful rural area is important for the livability, a good business climate and for recreation and tourism. (pg. 18)

All managers of roads, railways and waterways have (joint) responsibility for the conservation and improvement of intersecting routes for bicycle and pedestrian traffic when constructing and adapting infrastructure. The local and regional authorities make an inventory in advance of the effects of infrastructural measures on the possibilities for and the attractiveness of walking and cycling. (pg. 121)

MOBYCON.COM

https://open.overheid.nl/repository/ronl-archief-b78e7eec-caf3-437e-9b0e-2ed34836effc/1/pdf/structuurvisieinfrastructuur-en-ruimte-4.pdf (2012) (2012)

Spatial planning: Danish Example (2012)



MOBYCON.COM

https://danishbusinessauthority.dk/sites/defau lt/files/media/2012_planning_eng_guide.pdf (2012) ... clear aim that spatial planning should ... ensure that shops are easily accessible by all means of transport, especially walking, cycling and public transport. (pg. 12)

General structure of Local Authority Planning .. uses maps and text to show the local council's objectives for development and land use. (pg. 18)

Digital Planning: The local authorities upload and are responsible for the quality of:

— Local plans (and other valid historical plans) (pg. 32)

Work in progress (NL Ministry of Infrastructure): Vision on Mobility 2050



icaties Over OFL



en > Mobiliteitsvisie 2050

Mobiliteitsvisie 2050




Participation via an consultative body OFL (Overlegorgaan fysieke leefomgeving)



https://www.overlegorgaanfysiekeleefomgeving.nl/actuele+projecten/actuele+projecten+overzicht/consultati e+mobiliteitsvisie+2050/default.aspx

MOBYCON.COM

https://www.overlegorgaanfysiekeleefomgeving.nl/over+ofl/ofl-leden/default.aspx



Key words from the results of an nformal OFL stakeholderconsultation -

Active role of the

government

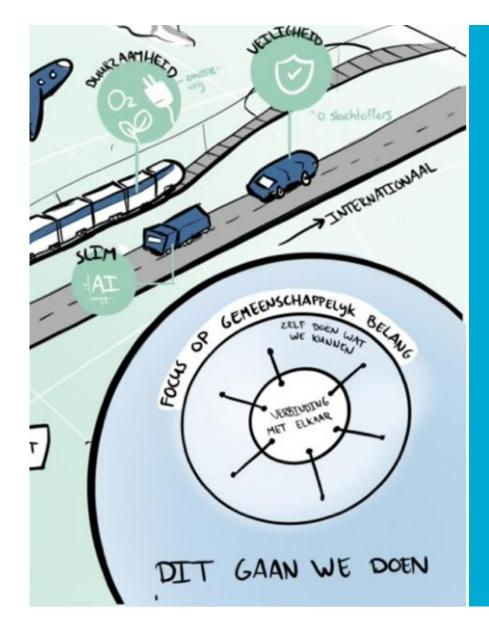
and transition





- Choices to make ...
- Needs for transport of people and goods
- What is the minimum for reachability?

- Walking, cycling, public transport
- What is the minimum for reachability?
- Smart mobility (AI) ...



Sustainability Road safety International connections

This we will do:


Focus on common interest We do what WE can do Connect with each other

Key words from the results of an informal OFL stakeholderconsultation (2022)



3. Lines and Data in basic documents and on maps

https://en.eurovelo.com/ev10

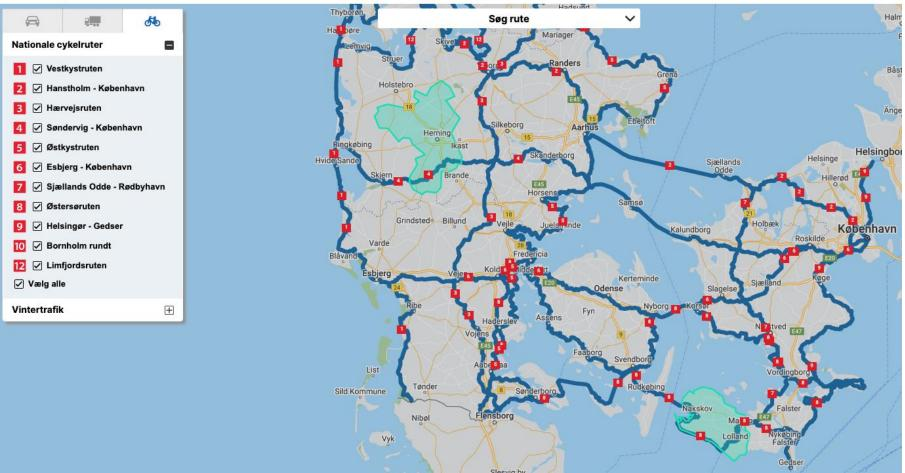


https://ecf.com/sites/ecf.com/files/TheBenefitsOfCycling2018.pdf

National routes in DK

Trafikinfo.dk

← Gå til vejdirektoratet.dk



Obviously attractive route in DK ...



The Castle Route on Fyn

Photo: ELS Production

You can now enjoy 660 km of pure idyll on the islands of Fyn, Langeland and Ærø. Follow winding roads through a landscape of idyllic villages, charming market towns and, in particular, manors and estates.







One of the nominated routes for 'cycle route of the year 2023'

Drie genomineerden Fietsroute van het Jaar 2023

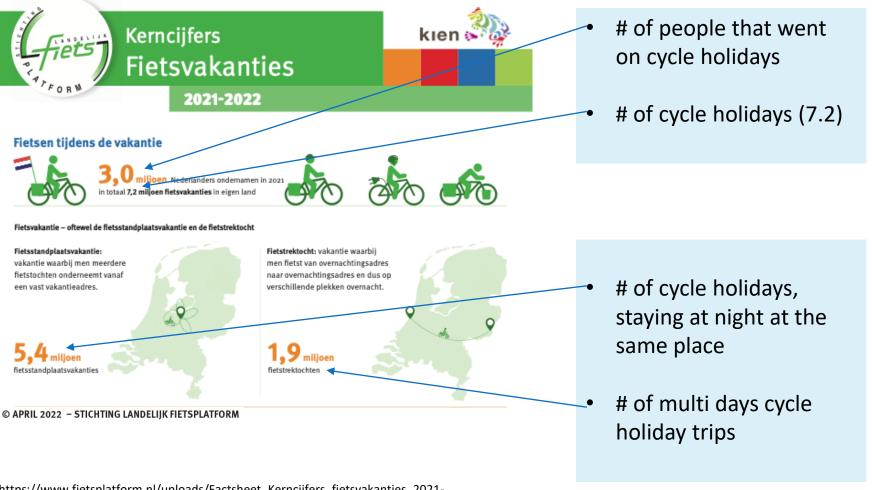
De Vänerleden in Zweden, de EuroVelo 5 in België en de Kastelenroute in Denemarken maken nog kans op de eretitel 'beste fietsroute van 2023'.

https://www.fietsenwandelbeurs.nl/fietsroute-van-het-jaar/

Fyn > Outdoor and bike > The Castle Route on Fyn



Kind of data to get into basic documents (1)

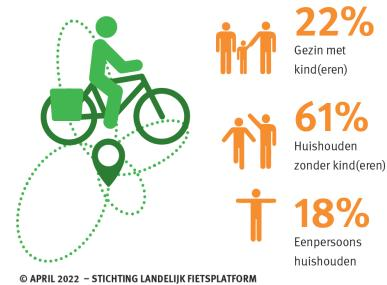


https://www.fietsplatform.nl/uploads/Factsheet_Kerncijfers_fietsvakanties_2021-2022_Fietsplatform.pdf

Kind of data to get into basic documents (2)

Profiel fietsvakantiegangers (16+)

Fietsstandplaatsvakantieganger



https://www.fietsplatform.nl/uploads/Factsheet_Kerncijfers_fietsvakanties_2021-2022_Fietsplatform.pdf



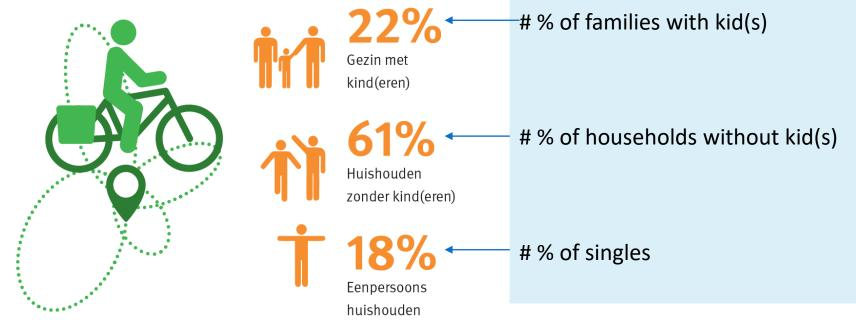
% of families with kid(s)# % of households without kid(s)# % of singles

Kind of data to get into basic documents (3)

https://www.fietsplatform.nl/uploads/Factsheet_Kerncijfers_fietsvakanties_2021-2022_Fietsplatform.pdf

Profiel fietsvakantiegangers (16+)

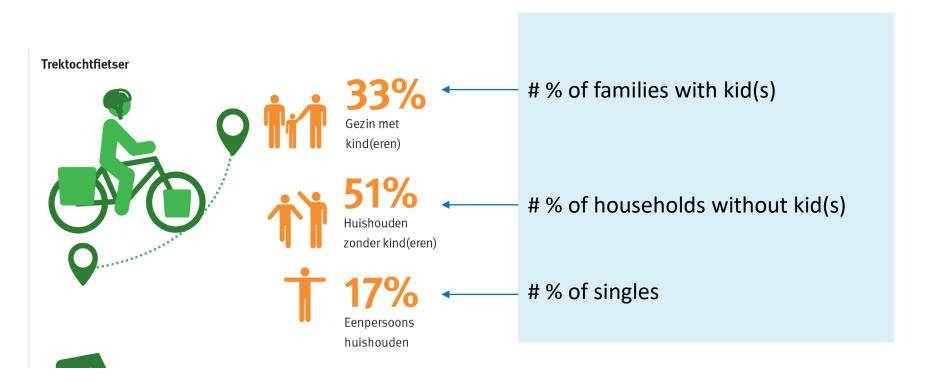
Fietsstandplaatsvakantieganger



© APRIL 2022 - STICHTING LANDELIJK FIETSPLATFORM

Kind of data to get into basic documents (4)

https://www.fietsplatform.nl/uploads/Factsheet_Kerncijfers_fietsvakanties_2021-2022_Fietsplatform.pdf



© APRIL 2022 – STICHTING LANDELIJK FIETSPLATFORM

Kind of data to get into basic documents (5)

Bestedingen (inschatting)

Berekening Fietsplatform op basis van: NBTC-NIPO, Continu Vakantieonderzoek 2019/2020 -Kien Onderzoek, Fietsvakanties en fietstrektochten in Nederland, 2021. De Afdeling Onderzoek 1.o.v. Fietsplatform, Fietstrektochten in Nederland 2018/2019. Verdere toelichting in het rapport Kernciffers Fietsvakanties 2021-2022.



1. 1.	Aantal fiets- vakanties	Aantal dagen	Bestedingen per persoon per dag	Totale uitgaven (euro)
Fietsstandplaats- vakantie	5,39 min	3,3	38 euro	677 min
Fietstrektocht	1,85	2,8	51 euro	265 min

Inschatting bestedingen tijdens fietsvakanties 9 van Nederlanders in Nederland in 2021

42 mln euro

Estimation of total expenses during cycle holidays per year

of € spent by people
staying at night at the
same place)
of € spent by people on
a multi day cycle trip)

of € spent all together

Kind of data to get into basic documents (6)

	EUROPEAN PARLIAMENT			
DIRECTORATE-GENERAL FOR INTERNAL POLICIES POLICY DEPARTMENT STRUCTURAL AND COHESION POLICIES				
~	Agriculture and Rural Development Culture and Education Fisheries Regional Development Transport and Tourism			
	THE EUROPEAN CYCLE ROUTE NETWORK EUROVELO			
EN DE/FR	STUDY	2012		

Summary in Danish: https://www.europarl.europa.eu/RegData/etudes/etu des/join/2012/474569/IPOL-TRAN_ET(2012)474569(SUM01)_DA.pdf "The estimate is as follows:

- 2.300 million cycle day trips per year.
- 20 million cycle holiday trips per year.
- €44 billion of gross revenues per year of which €9 billion accrued from cycle holidays."

pg. 118;

https://www.europarl.europa.eu/RegData/etudes/etudes/ join/2012/474569/IPOL-TRAN_ET(2012)474569_EN.pdf

Data on cycling ...

- cycling infrastructure (e.g. intensity and speed of cars on a cycle route)
- numbers on safety (subjective & objective)
- numbers of bicycle users on certain routes (daily cycling & crecreational cycling)
- data on how cyclists validate the infrastructure or the recreational route or the area
- % of cyclists among the custumers of shops and visitors of attractions (e.g. museum)

And realize ...

Civil servants make the difference ...

- they get big things on agendas and into policy documents
- they get lines on maps
- they get important data into basic documents



Thank you for your attention!

b.ensink@mobycon.com