









## National Park Zoning and Visitor Use Management in Parks Canada

Danish Coastal and Nature Tourism Conference Nyborg, Denmark

April 6, 2022

John Meek, RPP Senior Planner, Parks Canada

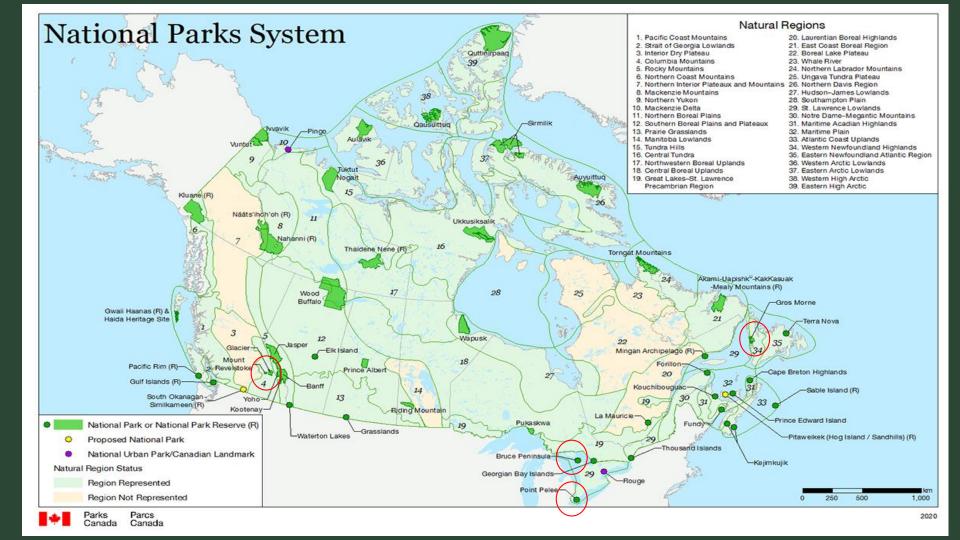


### **Topics for Today**

Welcome to Canada! Bienvenue au Canada! Velkommen til Canada

Introduction to Parks Canada Zoning Framework Mount Revelstoke and Glacier National Parks Point Pelee National Park

Examples of Visitor Use Management
Gros Morne National Park
Fathom Five National Marine Park





### Parks Canada Mandate

On behalf of the people of Canada, we protect and present nationally significant examples of Canada's natural and cultural heritage, and foster public understanding, appreciation and enjoyment in ways that ensure the ecological and commemorative integrity of these places for present and future generations.


Maintaining and improving the ecological integrity of the park

Facilitating high quality visitor experience opportunities

Conducting effective outreach, engagement and promotional activities









### What is a Management Plan?

- Outlines management direction for a national park, aligned with the Parks Canada Agency priorities
- Provides guidance to park managers over a 10-yr period
- A framework for consultation with Indigenous partners, stakeholders and the general public
- Approved and tabled in Parliament
- High-level, strategic, and results-based



# The Parks Canada Zoning Framework





### Why Zoning?

- Zoning concept, 1961 -Preservation lands and Development lands
- 5 zone framework established in 1967



Zoning first applied in 1961 at Point Pelee National Park



### Five Zone System

Integrated approach by which land and water areas are classified according to ecosystem and cultural resource protection requirements, and their capability and suitability to provide opportunities for visitor experience

Zone I Special Preservation

Zone II Wilderness Zone III Natural Environment Zone IV Outdoor Recreation

Zone V Park Services

Little or no visitation

Backcountry, few facilities

Minimal facilities

Campgrounds, full services

Park Office



### Application of Zoning

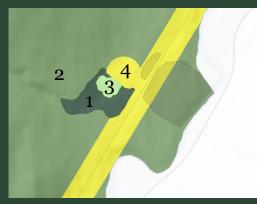
- National system, park-level application in the management plan
- Policy Not regulatory
- Visual representation for how the park is managed
- 2 components
  - Map
  - Text description
- The number of zones in a park may vary
- Majority of the park in zones I & II (85% +)



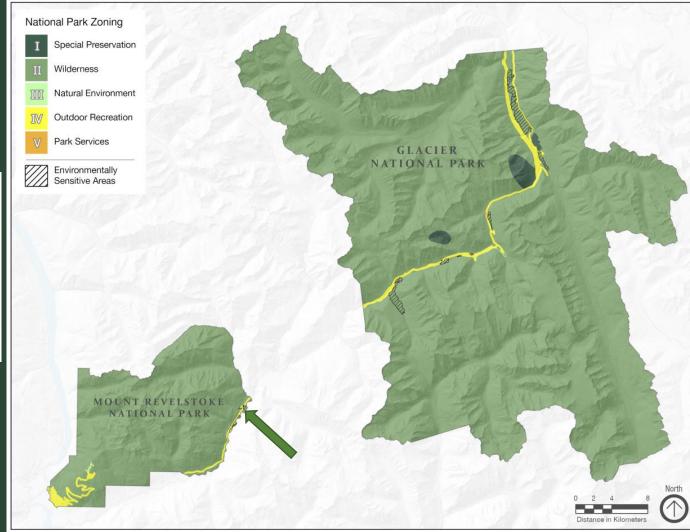




#### Giant Cedars Day Use Area




Zone Areas I & II 98% III & IV 2%






### Point Pelee National Park











## What is Visitor Use Management?

- Framework developed by Interagency Visitor Use Management Council
- 4 main elements for managing visitor use characteristics to achieve desired conditions
- highly flexible and adaptable for different scales and complexities
- Informed by the best available science, staff expertise, and public input





#### Parks Canada Departmental Plan

Management Plans

Strategic - outcomes

Strategies Objectives, targets

Zoning

Level of detail

Actions

Education & Information

Signage Communications Social Media Marketing Learn-to-programs Engineering & Infrastructure

Visitor Use Management

Planning

Trails
Day use areas
Gates / parking
Campgrounds
transportation

Enforcement

Compliance
Law enforcement
Reservations
Licensing
Agreements

years

10

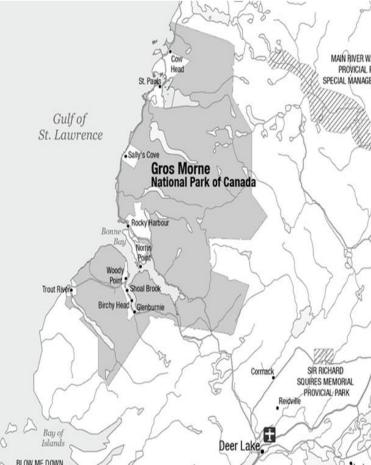
3-5

years

Annual

**Annual Business Plans** 





### Western Brook Pond Gros Morne National Park





- 3 km trail
- Pedestrian access

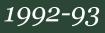




Controlled access through an ecologically sensitive area



2017-18









Safety Maintenance Accessibility

Visitor experience Emergency response Sustainability





Visitor Use Management Workshop



Draft Management Plan



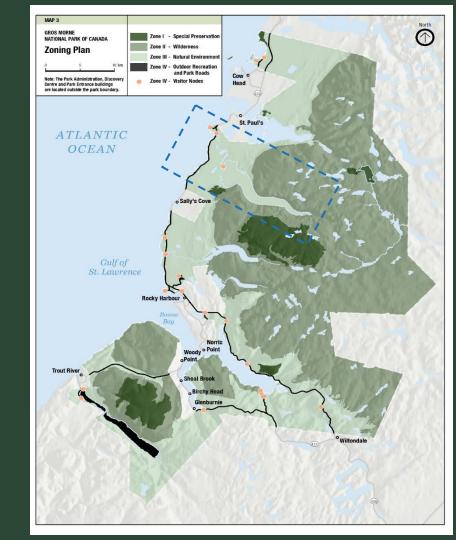
## Management Plan Objectives and targets

- Annual engagement with tour operators
- Water quality monitoring
- Backcountry toilets and garbage management
- Lower emission alternatives for boat tour
- Accessibility opportunities for visitors



### Park Zoning

"Use of personal vehicles and tour buses will not be permitted on the Western Brook Pond trail, nor will proposals for large-scale commercial development (i.e. hotels, restaurants or shops) or increased parking capacity."





### Flowerpot Island





#### Issue

- Rapid visitation growth and commercial interests
- Emerging concerns about ecological and cultural impacts, safety, quality experience





### Strategies and Actions

Interim capacity - 2017

Visitor Use Management Plan – 2021-26

- Capacity limits, scheduling, commercial licensing, education, infrastructure, compliance/enforcement
- Protect ecological integrity, work towards sustainable tourism



### In Summary

- Applied nationally across a diverse landscape
- Adaptable at the park level
- Involve engagement with Indigenous partners, stakeholders and the public
- Set expectations for park management
- Provide transparency & accountability



### Thank you - Merci - Tak skal du have

For more information visit:

https://www.pc.gc.ca/